

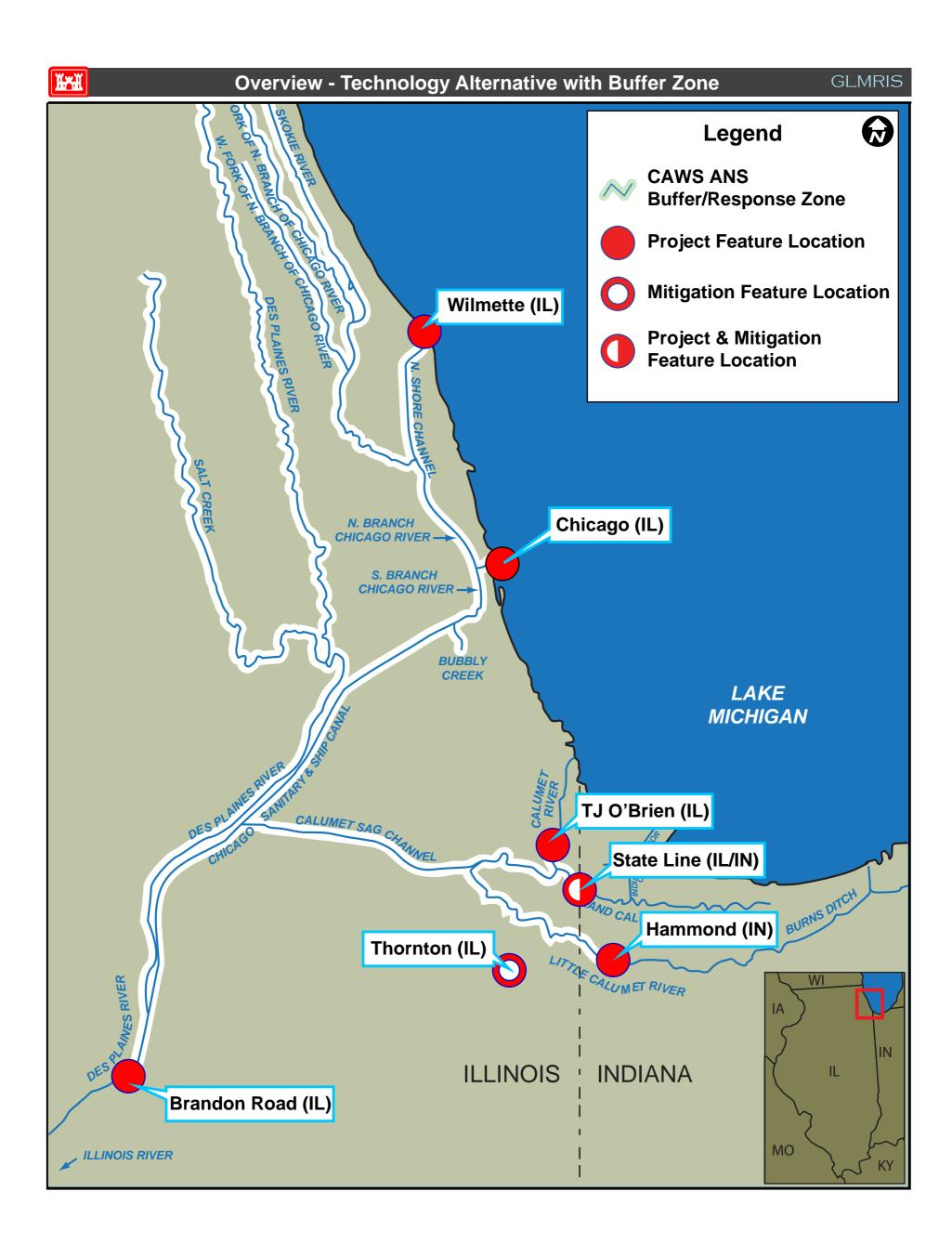


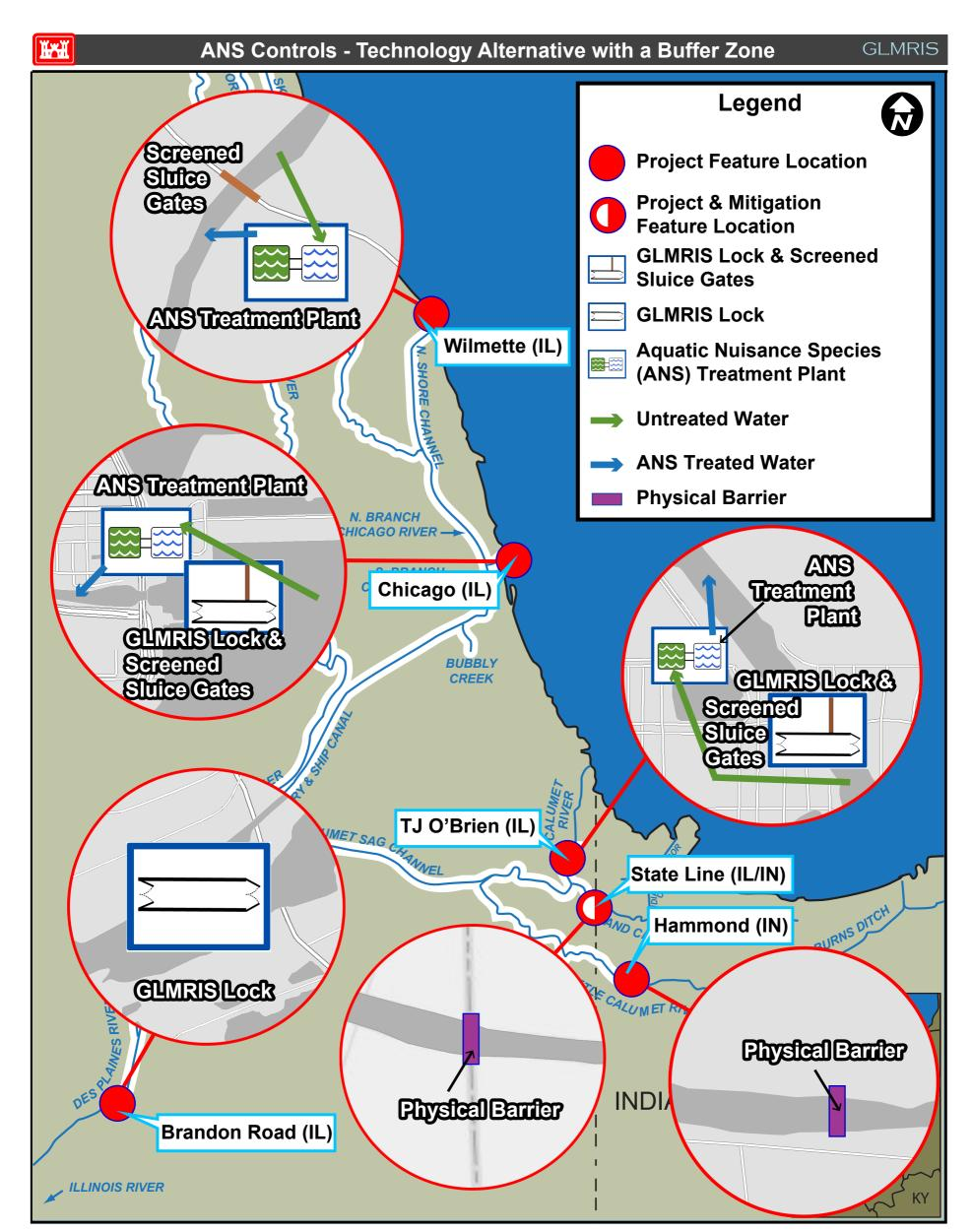
The GLMRIS Report

Map Package for the Technology Alternative with a Buffer Zone

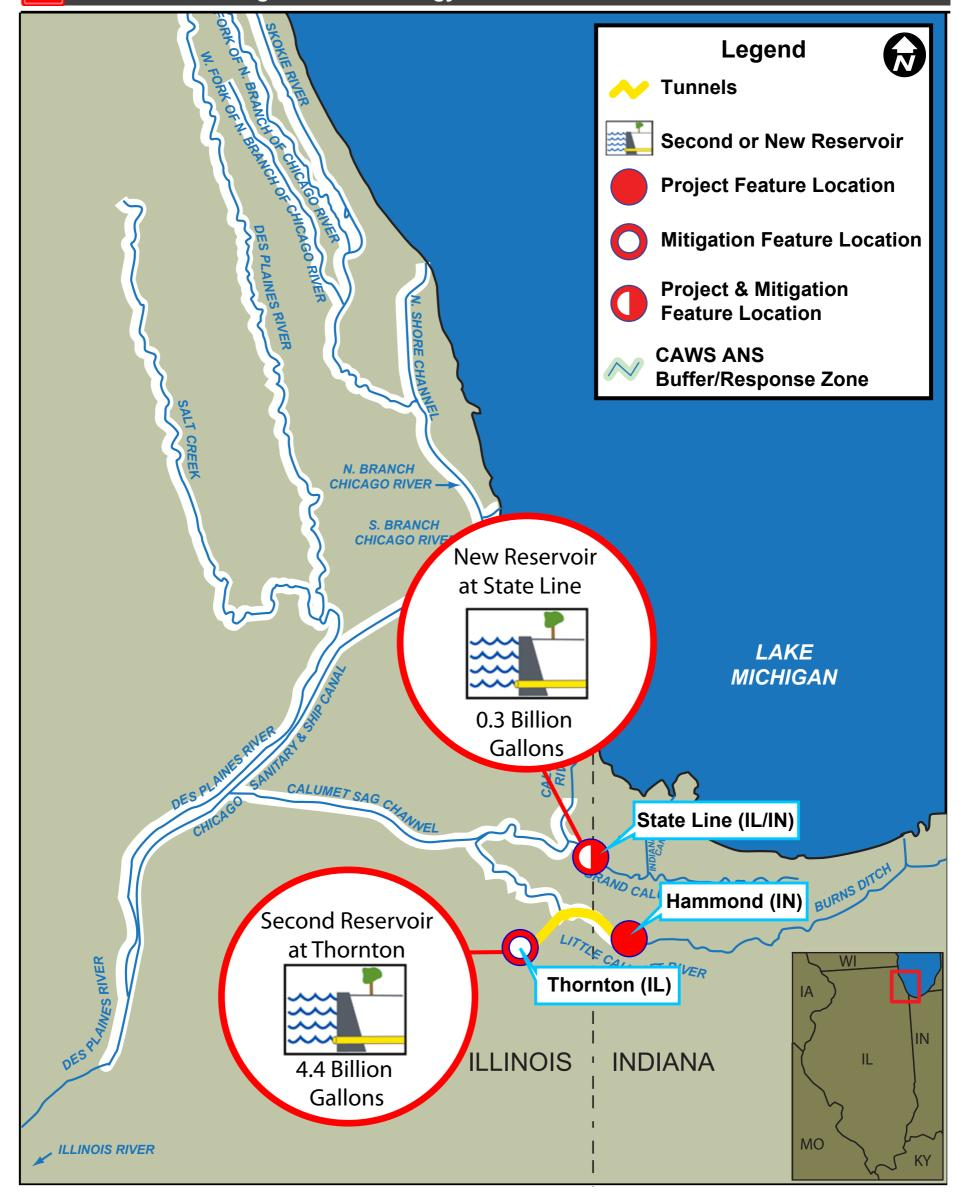




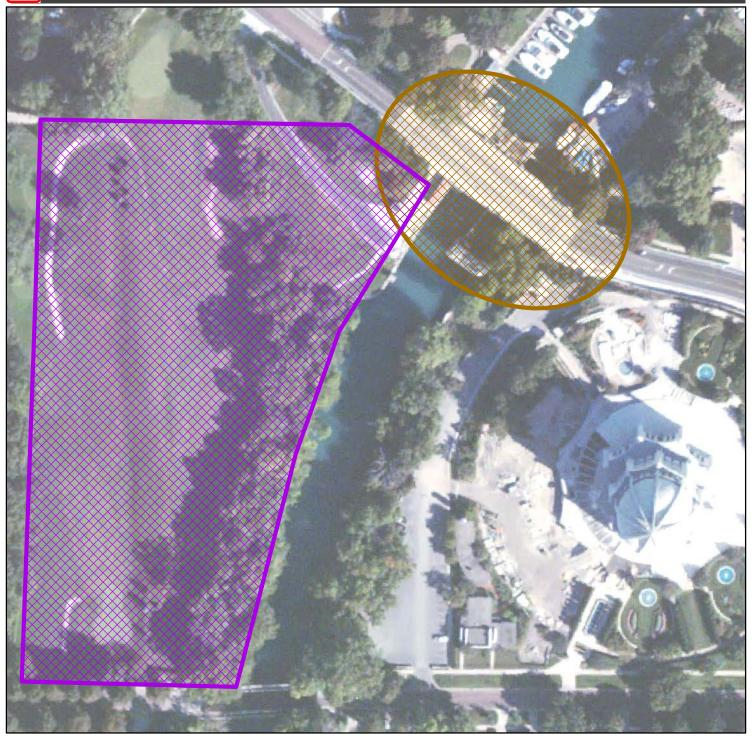












Legend June 2013

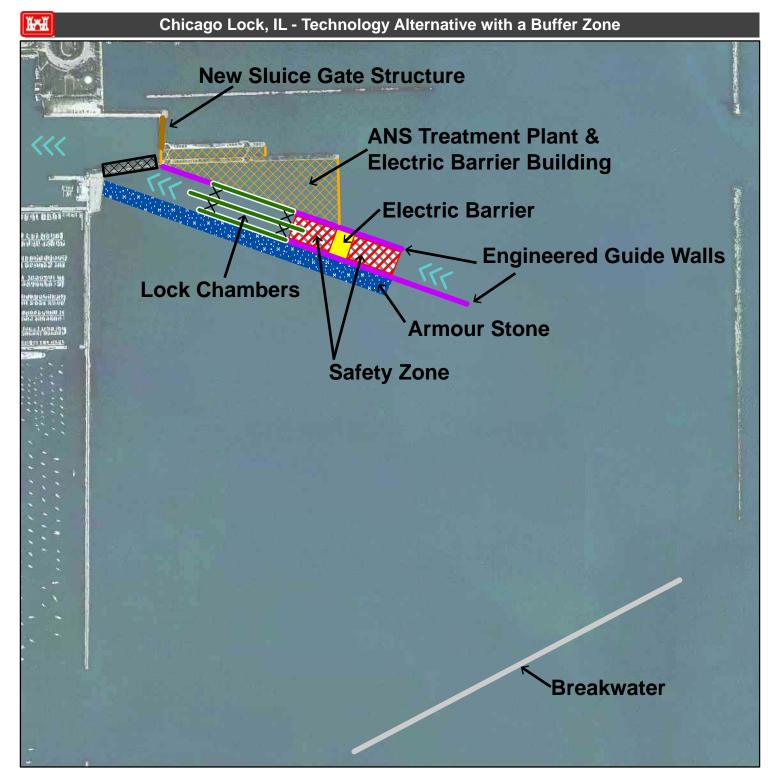
S s

Screened Sluice Gates



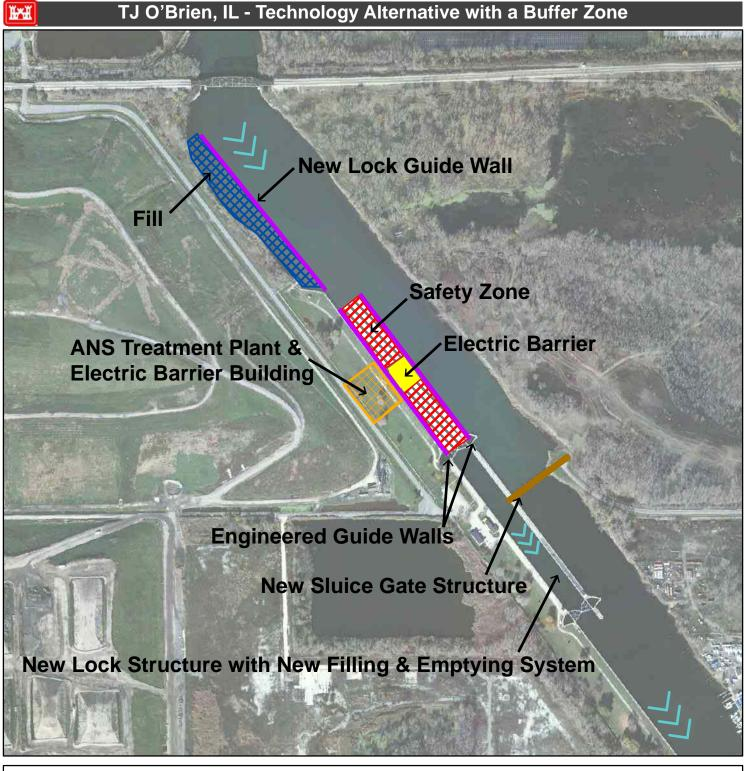
ANS Treatment Plant & Site Acess will be within Hatched Area

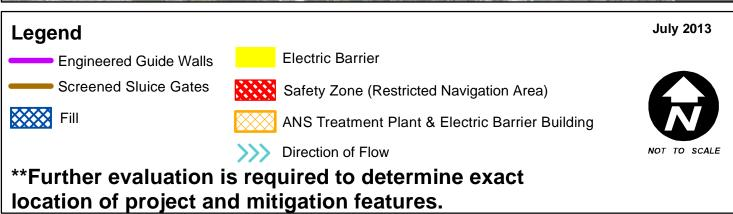






location of project and mitigation features.









Legend June 2013



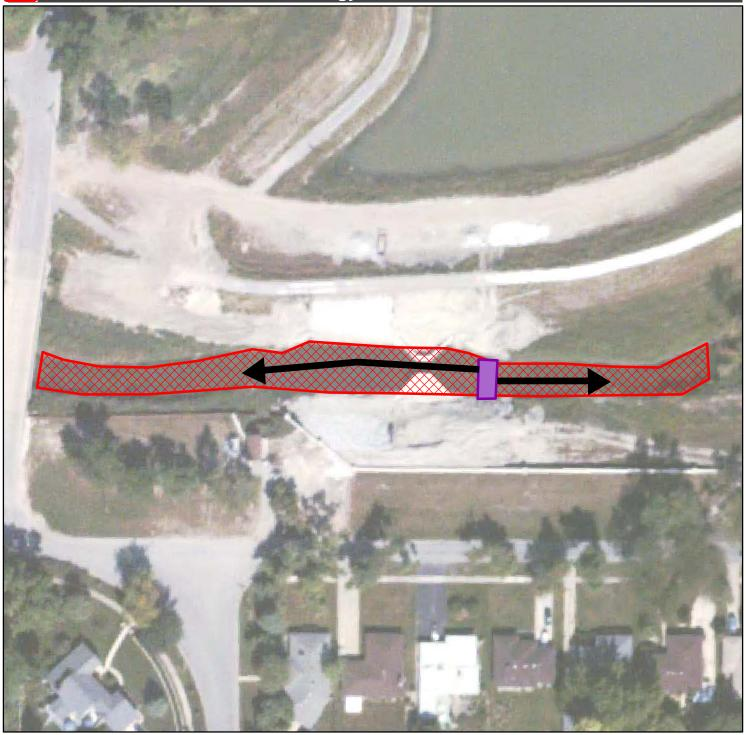
Physical Barrier



Physical Barrier will be within Hatched Area







Legend

Pł

Physical Barrier

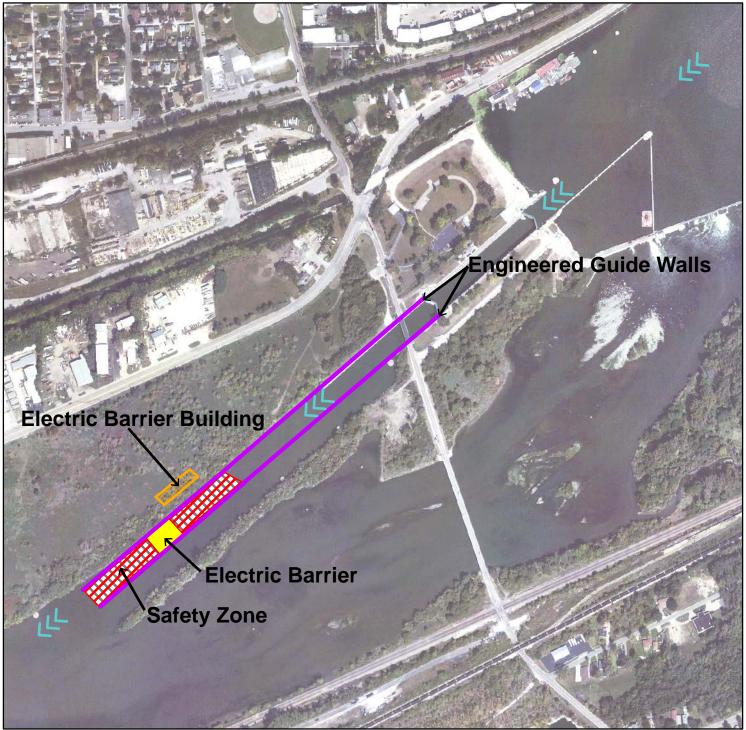
Physical Barrier will be within Hatched Area



June 2013



Brandon Road, IL - Technology Alternative with a Buffer Zone





Engineered Guide Walls

CCC Direction of Flow

Electric Barrier Building



Electric Barrier



Safety Zone (Regulated Navigation Area)



OT TO SCALE